Certified Sanborn® Map Report Enhancements for 2009

The accompanying Certified Sanborn Map Report reflects a number of enhancements that make it easier for you to review these historical maps. EDR has digitally joined together the more than one million fire insurance maps from the Sanborn Library collection so that your target property is centered, making it easier for you to review adjoining properties. Here is a list of the new features:

• Your target property is centered on each map. You can quickly locate your target property and view adjoining properties. Plus, adjoining properties are included more often, reducing your need to refer to additional maps.

• All maps are now displayed at a uniform scale. This makes it easier for you to view changes to the property over time.

• We've increased coverage by adding thousands of new maps from 40 cities for years 1994-2007.

• A new Map Key and Sheet Thumbnails let you reference sheet numbers, year and volume of original Sanborn Map panels used for this report.

For more information about the new enhancements to the Certified Sanborn Map Report, contact your EDR representative at 800-352-0050.

Sanborn Sheet Thumbnails

This Certified Sanborn Map Report is based upon the following Sanborn Fire Insurance map sheets.



1969 Source Sheets



Volume 1, Sheet 17

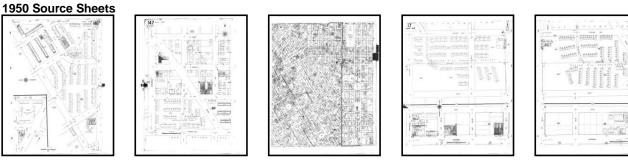




Volume 2, Sheet 146



Volume 2, Sheet 147



Volume 1, Sheet R

Volume 1, Sheet 17

Volume 1, Sheet 18

Volume 2, Sheet 146





Volume 2, Sheet 147

Volume 2, Sheet 146

1916 Source Sheets

		The second second
	- · · · · ·	- United and

Volume 1, Sheet 17

Volume 1, Sheet 18




Volume 2, Sheet 147





1905 Source Sheets





Volume 2, Sheet 147

Volume 2, Sheet 146

1904 Source Sheets



Volume 1, Sheet 23



Volume 1, Sheet 24







14




Volume 1, Sheet 11

Volume 1, Sheet 14

Volume 1, Sheet 14

Volume 1, Sheet XXXX

1888 Source Sheets



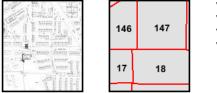


Volume 1, Sheet 11

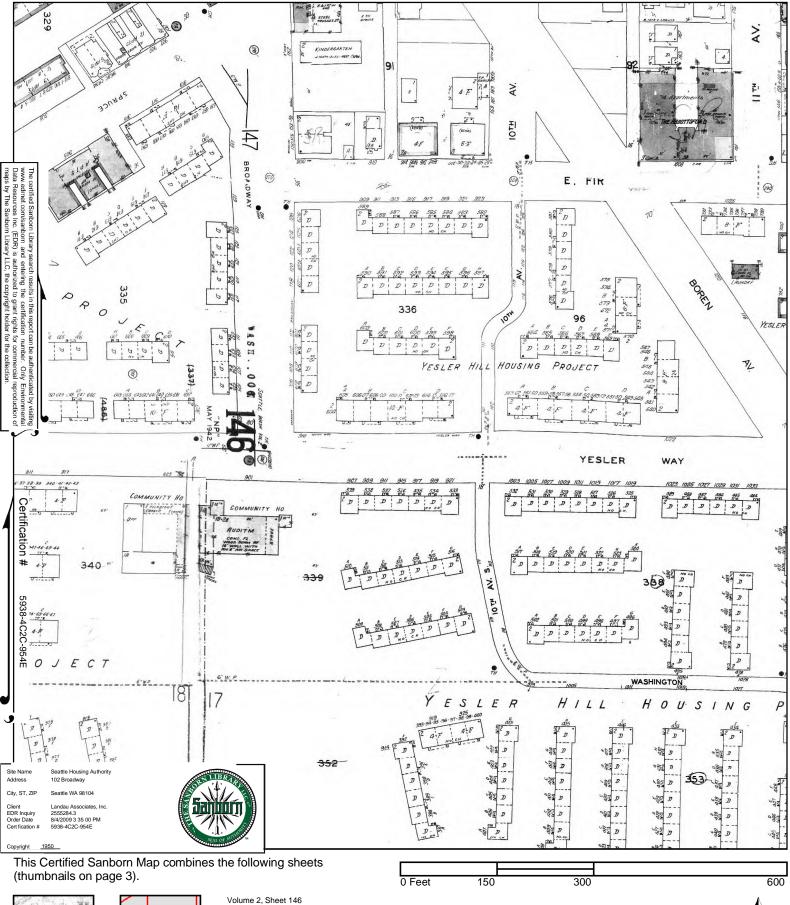
Volume 1, Sheet 15


2555284 - 3 page 5



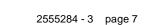


Volume 1, Sheet 17 Volume 1, Sheet 18 Volume 2, Sheet 146 Volume 2, Sheet 147

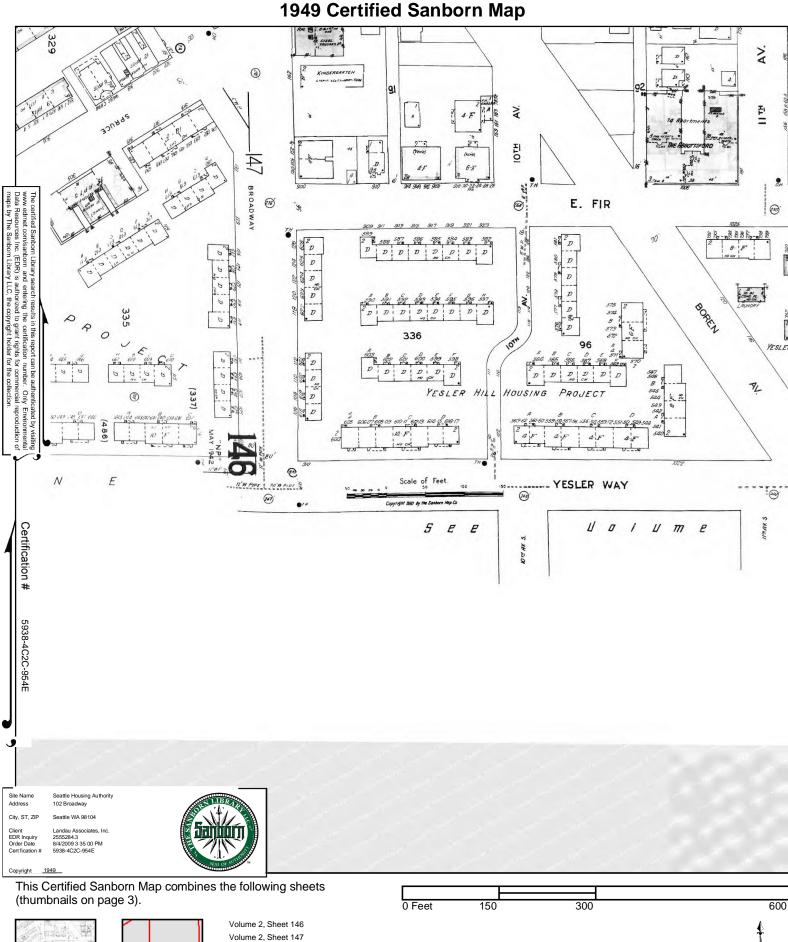







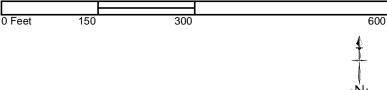


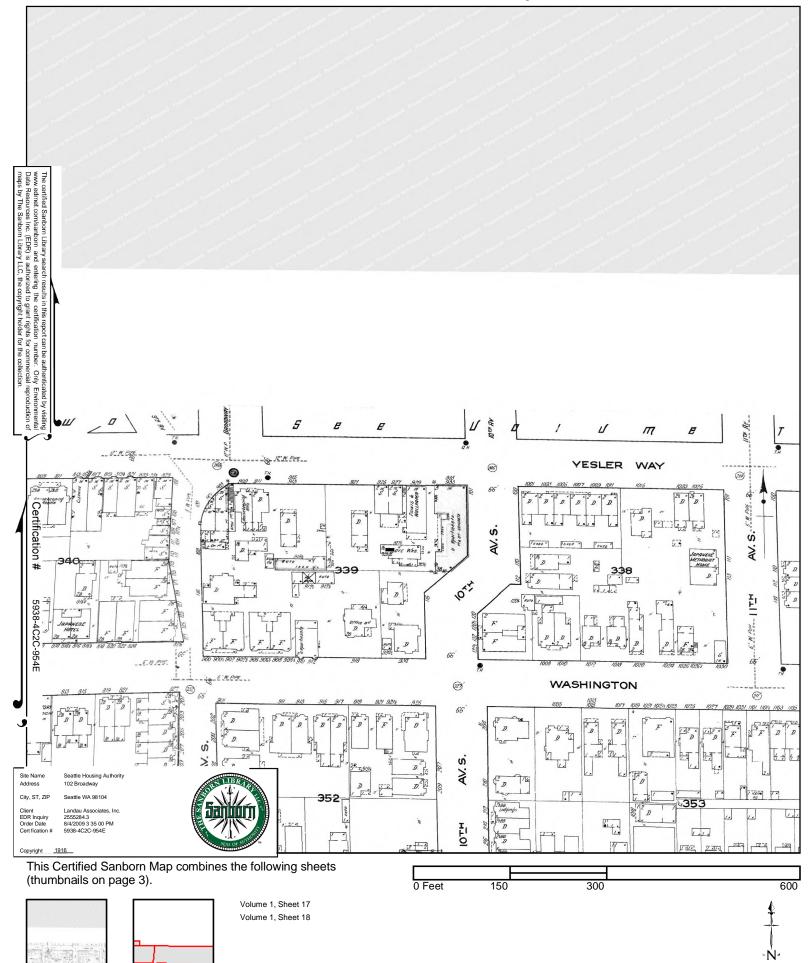
٠Ň







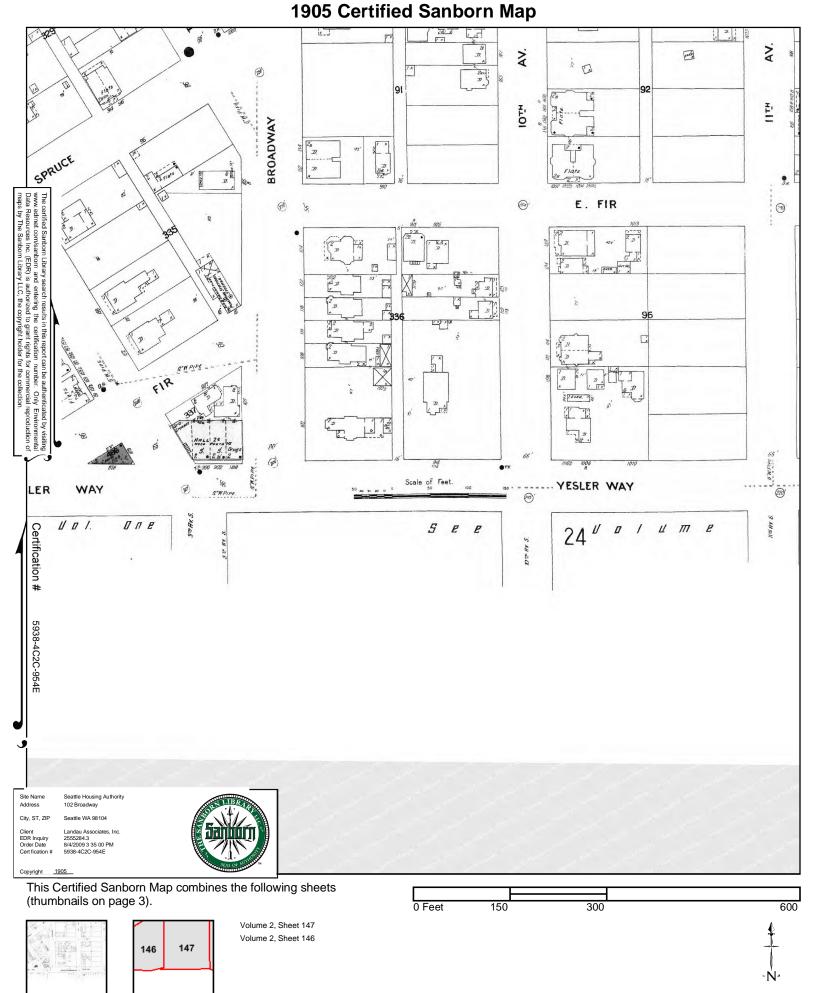




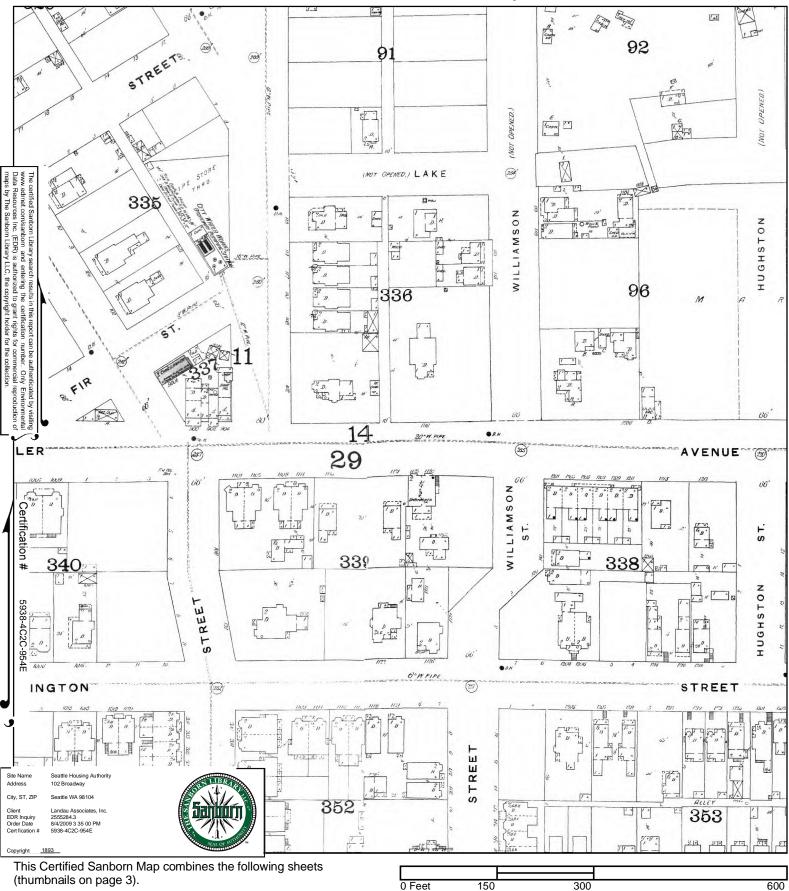
17

18

2555284 - 3 page 9




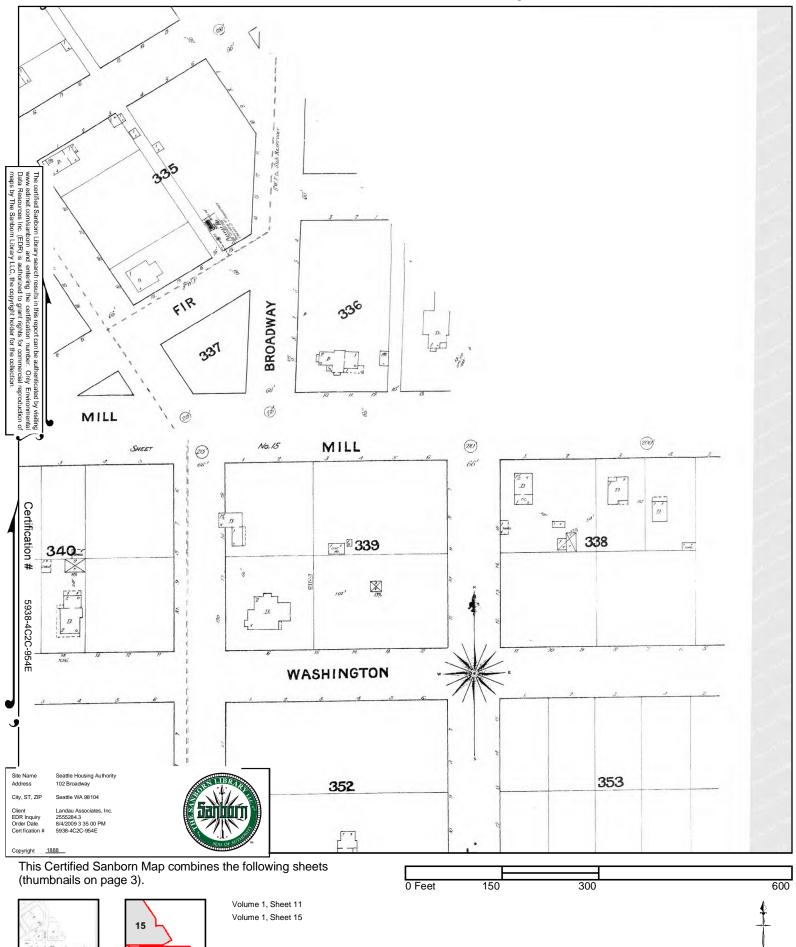












11

۶N

Seattle Housing Authority

102 Broadway Seattle, WA 98104

Inquiry Number: 2555284.3 August 04, 2009

Certified Sanborn® Map Report



440 Wheelers Farms Road Milford, CT 06461 800.352.0050 www.edrnet.com

Certified Sanborn® Map Report

Site Name: Seattle Housing Authority 102 Broadway Seattle, WA 98104	Client Name: Landau Associates, Inc. 130 Second Avenue South Edmonds, WA 98020	EDR [®] Environmental Data Resources Inc
EDR Inquiry # 2555284.3	Contact: Mark Brunner	

The complete Sanborn Library collection has been searched by EDR, and fire insurance maps covering the target property location provided by Landau Associates, Inc. were identified for the years listed below. The certified Sanborn Library search results in this report can be authenticated by visiting www.edrnet.com/sanborn and entering the certification number. Only Environmental Data Resources Inc. (EDR) is authorized to grant rights for commercial reproduction of maps by Sanborn Library LLC, the copyright holder for the collection.

Certified Sanborn Results:

Site Name:	Seattle Housing Authority
Address:	102 Broadway
City, State, Zip:	Seattle, WA 98104
Cross Street:	
P.O. #	818003.010
Project:	Seattle Housing
Certification #	5938-4C2C-954E

Maps Provided:

1893	1969
1904	
1905	
1916	
1949	
1950	

Certification # 5938-4C2C-954E The Sanborn Library includes more than 1.2 million Sanborn fire insurance maps, which track historical

Sanborn® Library search results

8/04/09

Sanborn fire insurance maps, which track historical property usage in approximately 12,000 American cities and towns. Collections searched:

Library of Congress
University Publications of America
EDR Private Collection

Limited Permission To Make Copies

Landau Associates, Inc. (the client) is permitted to make up to THREE photocopies of this Sanborn Map transmittal and each fire insurance map accompanying this report solely for the limited use of its customer. No one other than the client is authorized to make copies. Upon request made directly to an EDR Account Executive, the client may be permitted to make a limited number of additional photocopies. This permission is conditioned upon compliance by the client, its customer and their agents with EDR's copyright policy; a copy of which is available upon request.

Disclaimer - Copyright and Trademark notice

This Report contains certain information obtained from a variety of public and other sources reasonably available to Environmental Data Resources, Inc. It cannot be concluded from this Report that coverage information for the target and surrounding properties does not exist from other sources. NO WARRANTY EXPRESSED OR MPLIED, IS MADE WHATSOEVER IN CONNECTION WITH THIS REPORT. ENVIRONMENTAL DATA RESOURCES, INC. SPECIFICALLY DISCLAIMS THE MAKING OF ANY SUCH WARRANTIES, INCLUDING WITHOUT LIMITATION, MERCHANTABILITY OR FITNESS FOR A PARTICULAR USE OR PURPOSE. ALL RISK IS ASSUMED BY THE USER. IN NO EVENT SHALL ENVIRONMENTAL DATA RESOURCES, INC. BE LIABLE TO ANYONE, WHETHER ARISING OUT OF ERRORS OR OMISSIONS, NEGLIGENCE, ACCIDENT OR ANY OTHER CAUSE, FOR ANY LOSS OF DAMAGE, INCLUDING, WITHOUT LIMITATION, SPECIAL, INCIDENTAL CONSEQUENTIAL, OR EXEMPLARY DAMAGES. ANY LIABILITY ON THE PART OF ENVIRONMENTAL DATA RESOURCES, INC. IS STRICTLY LIMITED TO A REFUND OF THE AMOUNT PAID FOR THIS REPORT. Purchaser accepts this Report "AS IS". Any analyses, estimates, ratings, environmental risk levels or risk codes provided in this Report are provided for illustrative purposes only, and are not intended to provide, nor should they be interpreted as providing any facts regarding, or prediction or forecast of, any environmental risk for any property. Only a Phase I Environmental Site Assessment performed by an environmental professional can provide information regarding the environmental risk for any property. Additionally, the information provided in this Report is not to be construed as legal advice.

Copyright 2009 by Environmental Data Resources, Inc. All rights reserved. Reproduction in any media or format, in whole or in part, of any report or map of Environmental Data Resources, Inc., or its affiliates, is prohibited without prior written permission.

EDR and its logos (including Sanborn and Sanborn Map) are trademarks of Environmental Data Resources, Inc. or its affiliates. All other trademarks used herein are he property of their respective owners.

Certified Sanborn® Map Report Enhancements for 2009

The accompanying Certified Sanborn Map Report reflects a number of enhancements that make it easier for you to review these historical maps. EDR has digitally joined together the more than one million fire insurance maps from the Sanborn Library collection so that your target property is centered, making it easier for you to review adjoining properties. Here is a list of the new features:

• Your target property is centered on each map. You can quickly locate your target property and view adjoining properties. Plus, adjoining properties are included more often, reducing your need to refer to additional maps.

• All maps are now displayed at a uniform scale. This makes it easier for you to view changes to the property over time.

• We've increased coverage by adding thousands of new maps from 40 cities for years 1994-2007.

• A new Map Key and Sheet Thumbnails let you reference sheet numbers, year and volume of original Sanborn Map panels used for this report.


For more information about the new enhancements to the Certified Sanborn Map Report, contact your EDR representative at 800-352-0050.

Sanborn Sheet Thumbnails

1969 Source Sheets

This Certified Sanborn Map Report is based upon the following Sanborn Fire Insurance map sheets.





Volume 1, Sheet R















Volume 2, Sheet 148



Volume 2, Sheet 149

1949 Source Sheets




Volume 2, Sheet 147



Volume 2, Sheet 148

Volume 2, Sheet 149

1916 Source Sheets





Volume 1, Sheet 18

Volume 1, Sheet 19

1905 Source Sheets



148 74



Volume 2, Sheet 147

Volume 2, Sheet 148

Volume 2, Sheet 149

1904 Source Sheets





Volume 1, Sheet 25

26 ÷

1893 Source Sheets

Volume 1, Sheet 24









Volume 1, Sheet 14

Volume 1, Sheet 15

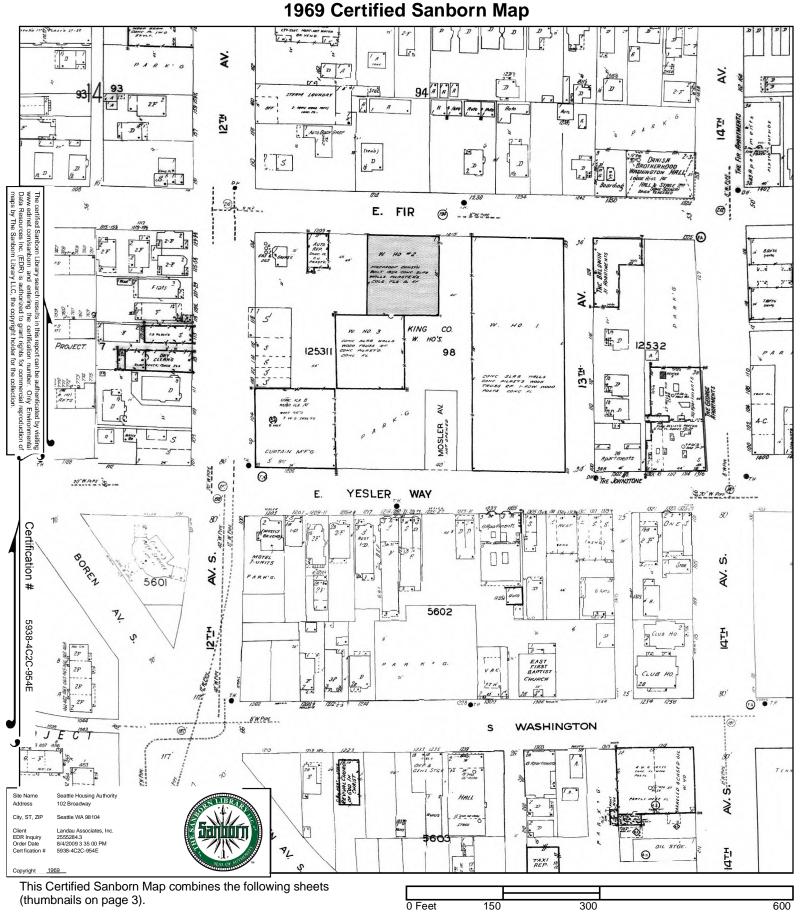
Volume 1, Sheet XXXX

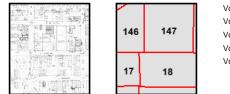
Volume 1, Sheet 29

Volume 1, Sheet 26

	-	1 0	200	11	997
221					
	80	3 - 4	1040	8	stul L
39.	.4				
	1	12			
	8	anual de			
		-fil.	6704	4191	121 420
		1.0		1 PC	
				1.000	
		1 1	Ch d		91.0
	Sec. 1				-
1	99		1007		1-12
	- A TT		6.0		1
: 29	G-A	62 E		Q 1 5	
10					
雨		0 0	9 33	35 11	
	100		arto.	日 - 2	675


Volume 1, Sheet 30

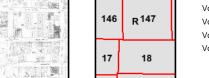




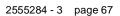
Volume 1, Sheet 18 Volume 1, Sheet 19 Volume 2, Sheet 147 Volume 2, Sheet 148 Volume 2, Sheet 149

۰N






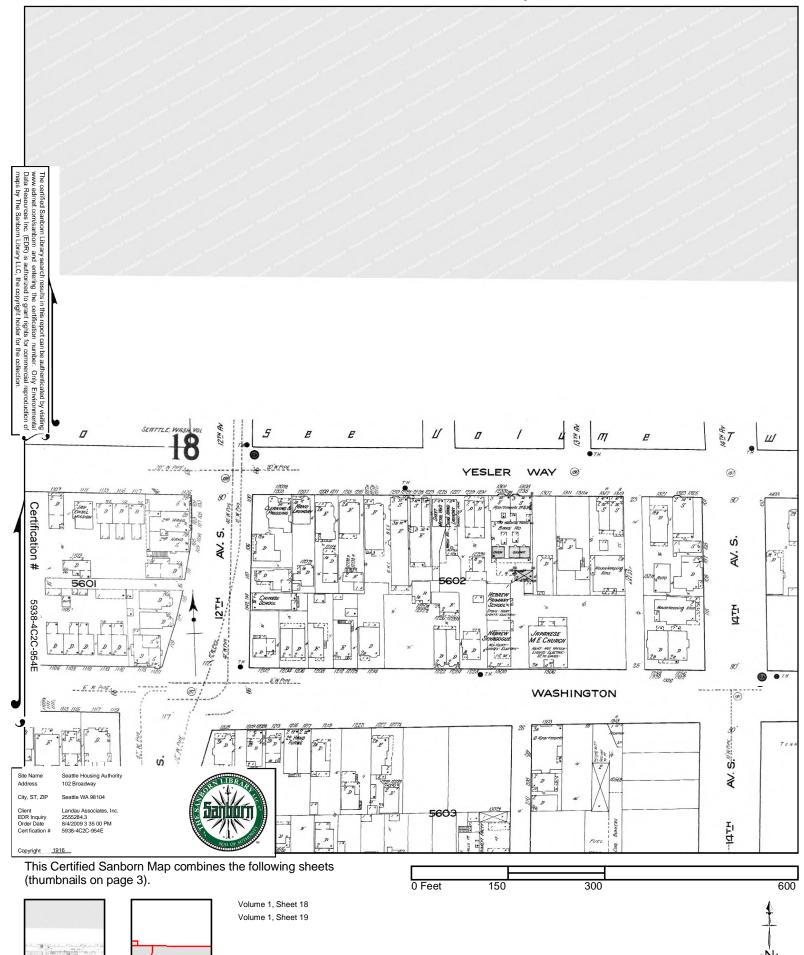




۰N




2555284 - 3 page 68

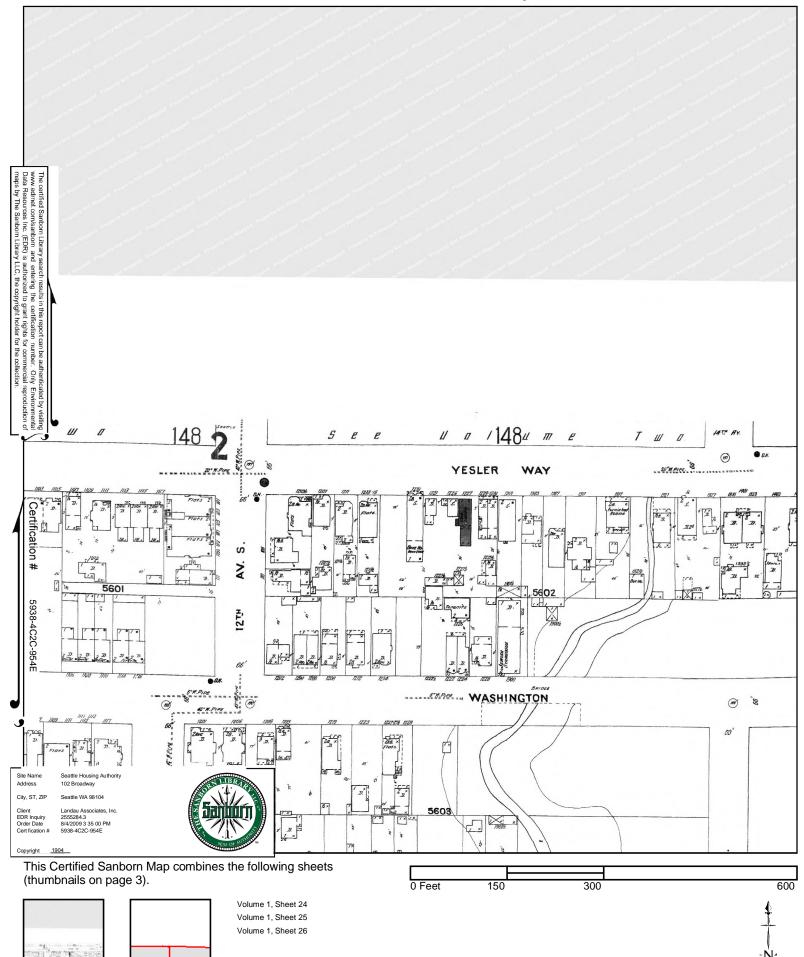


17

18

2555284 - 3 page 69

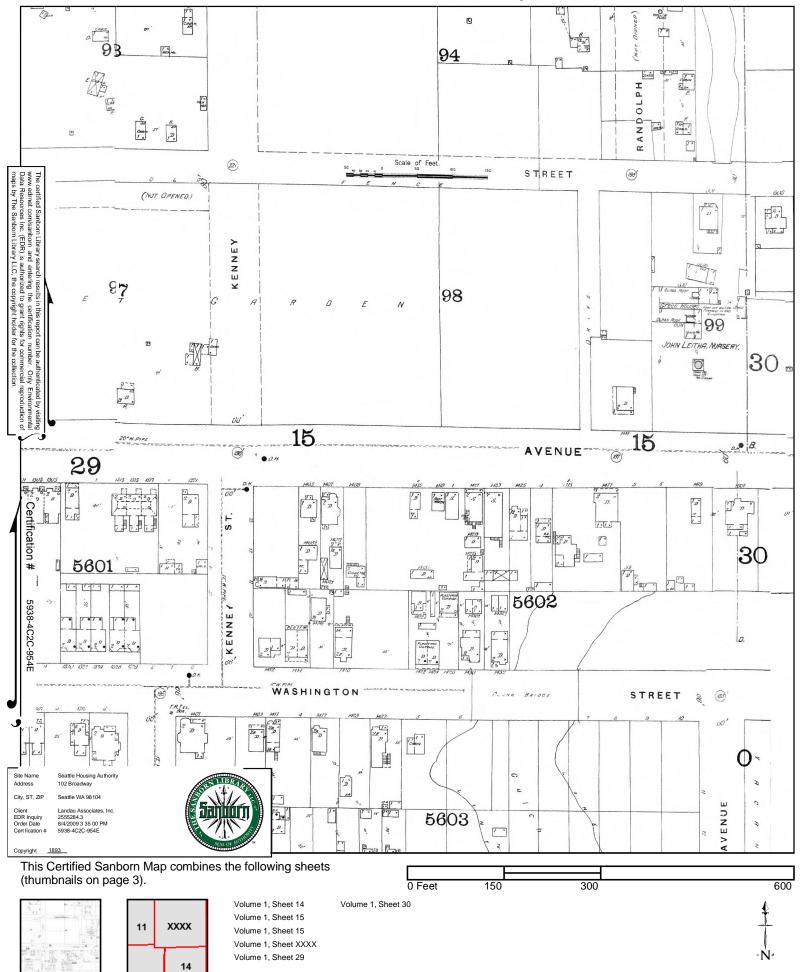




23

24

1893 Certified Sanborn Map



Seattle Housing Authority

102 Broadway Seattle, WA 98104

Inquiry Number: 2555284.3 August 04, 2009

Certified Sanborn® Map Report



440 Wheelers Farms Road Milford, CT 06461 800.352.0050 www.edrnet.com